



AGENDA

Public meeting 2 results and discussion Proposed final language Prioritization rubric draft Survey results - final

BRACKENRIDGE PARK RECONCILED PLAN









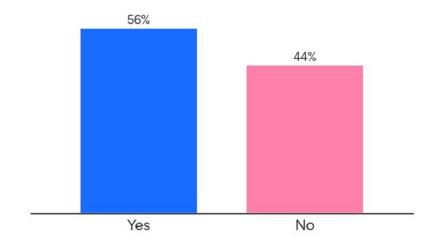
ORIGINAL

Does the recreation project negatively impact the ecology?

PROPOSED

Does the proposed recreational use appropriately integrate with the river's natural ecology?

Changed River Criterion: Do you agree with the proposed wording?

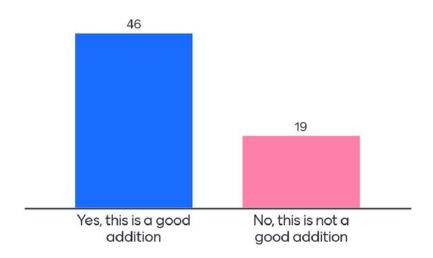








New Circulation Criterion: Does the project include traffic mitigation features within and adjacent to the park?





Respect for People and Nature

Projects should promote inclusivity and should not privilege users based on class, race, cultural tradition, age, income, physical ability, or other factors.

Projects should promote free use of the park, and where possible, should open access to areas of the park which are currently restricted

Projects should protect or enhance natural resources and habitat and should integrate nature into the recreational experience to further people's connection to nature.

Projects should be implemented for long-term sustainability including a plan for and funding of maintenance, operations, and programming.



Respect for History and Culture

Projects should honor and interpret cultural history including comprehensive traditions of use.

Where existing physical history can be preserved, it should be; where that is not possible or nothing remains to be preserved, interpretation (through a variety of means) should be incorporated.

Projects should take the entire history of the area which is now Brackenridge Park into consideration, including aboriginal/indigenous use, Spanish colonial development, the land uses precedent to establishment of the park, and the history of the park itself. Further, projects should contribute to the public's understanding of that full history and should include all periods of interpretation.



Respect for Compromise

If a project has internal conflict between principles but is still deemed worthy of implementation by the evaluation process, divergent principles should be respected through a balanced approach; no principle may be ignored.



<u>River</u>

Does the project prevent flooding of homes and structures surrounding the park?

Does the project include nature-based solutions?

Does the project respect the comprehensive historic and ecological character of the river?

Does the project increase access to the river where appropriate?

Does the project preserve, improve, or contribute positively to the river ecology?

Does the project preserve/improve river recreation?

Does the proposed recreational use appropriately integrate with the river's natural ecology?

Does the project allow safe access to the river for spiritual and diverse interests?

Does the project replace habitat that is being lost in other areas of the park?



Architecture/Archaeology

Does the project balance ecological or natural resources with built resources?

Does the project enhance the public's understanding of the park's full history and culture?

Does the project enhance the interpretation of the water story of the park? Does it enhance the ecological and cultural story of the park?

Does the project reinforce the unique and distinctive character areas of the park?

Does the project utilize historic structures in order to increase their utility or useful life?

Does the project increase or result in space that is accessible for public use?

Does the project enhance understanding and interpretation of historic and culturally significant uses of the park?



Land

Does the project protect, restore, or enhance natural ecosystems in the park?

Does the project incorporate non-invasive native and climate-adapted plant materials?

Does the project prioritize natural ecology while also incorporating nature-focused recreational access, where appropriate?

Does the project incorporate nature-based solutions and maximize the benefits of nature for public health, habitat, and environmental sustainability?

Does the project preserve park open space?

Does the project preserve or increase the amount of natural area within the park as a whole?

Does the project interpret and educate people about natural systems including their ecological, spiritual, historic, and climate-conscious value?



Circulation/Connections

Does the project improve parking availability while not impacting existing open space or increasing impervious cover?

Does the project incorporate universal design and accessible principles?

Does the project resolve pedestrian/bicyclist/traffic conflicts?

Does the project enhance pedestrian and bicycle connectivity between major transportation modes (bus, vehicular) and destinations?

Does the project connect circulation and parking outside the park to amenities in the park?

Does the project enhance park wayfinding and navigation?

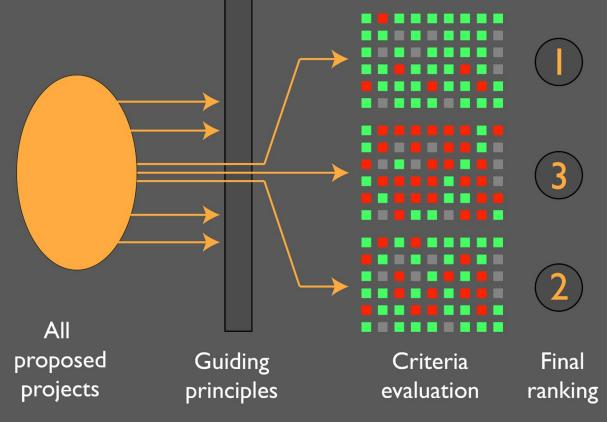
Does the project include design features that improve and promote public safety while respecting nature?

Does the project balance wildlife and human corridors?


Does the project include traffic mitigation features within and adjacent to the park?








PARK RECONCILED PLAN





Project Name
Brief project description or location/boundaries

INSERT PROJECT DESCRIPTION HERE: Et elendi non plique earibus daectatis aditas es si idebit aturest, sum atiorum quo con rest et audamus, te volorem dolupiendam, omni repedipsum et maiorrum expe nonsequam que nihiciatquia quas reprat earunt quo con net occusdamet imus aliae nam rest optataquibus voluptata nis por ressitis aut ius.

Et quatus eatiatur sequibus.

Ut aliquis denim ut hariatem facest, numet et officia vent offici unt volo omnimus cipsam as quo eum que moluptatur saperspis deles volorem hitatem que culpa sit assintum si cum rem et et occus aut eumauatur si coreribus adiasimus et auam, a explabo riatemauid mo aui occates ad que imeture ssimus dolorro cume pro blaboria sit ut essintatatam cus volo egguunti quatatectata erit eos doloriam que sa dolorerepero velese estiumquas essit pel illautemqui aligniat

Lum accum, nobit volor miliaecum, ut faceaque re et vitis sintor sam qui in eniminitas ut a at dolendebit, nate dis molorio ipsam, officit, iditati auideles estiae labo. Et por ma quamus, alit et aut harupta essi cus si voloritas aborporecepe laccuscid mil minctum quam voluptat.

Molupta in est aut dolupta ducia plibusapit molorum fuga. Pidemporest, temporumque esecessi ditibus ab ipisci bla comnisciis et erchicto qui quias aliquaecto ellupta sperspi endelicta veliquia ventis ea is et od ex excessit et et, in persperum que as eumquis simessimpo ssimagnati blam quis expliquis modis molorrum consectatia ipiciis volore la el minvia ipiciis volore minvEd mod entendem reped explitaquia velitem re reium verferunto et et ella sitio. Ut as aut volores cienimusci voluptas velitam, nonsend ellore plias rest aut ditaquae exerest invendi dendis

Type of Project	Traffic Impact Analysis Completed?	Landscape Plan?	Ecology Assesment Completed?
Demo/Reno/Resto/New Con	Yes - Doc ###	yes/no	Yes - Doc ###

Restore/Rehabilitate Catalapa-Pershing Ecosystem restoration and trails at existing drainageway



INSERT PROJECT DESCRIPTION HERE: Et elendi non plique earibus daectatis aditas es si idebit aturest, sum atiorum quo con rest et audamus, te volorem dolupiendam, omni repedipsum et maiorrum expe nonsequam que nihiciatavia quas reprat earunt quo con net occusdamet imus aliae nam rest optataquibus voluptata nis por ressitis aut ius.

Et quatus ectiatur sequibus.

Ut aliquis denim ut hariatem facest, numet et officia vent offici unt volo omnimus cipsam as quo eum que moluptatur saperspis deles volorem hitatem que culpa sit assintum si cum rem et et occus aut eumquatur si coreribus adiasimus et quam, a explabo riatemquid mo qui occates ad que imeture ssimus dolorro cume pro blaboria sit ut essintotatam cus volo eaquunti quatatectota erit eos doloriam que sa dolorerepero velese estiumavas essit pel illautemqui aligniat



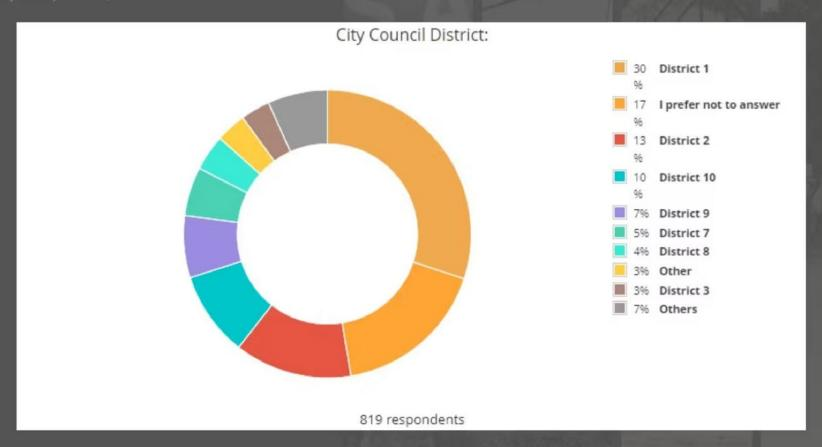
Lum accum, nobit volor miliaecum, ut faceaque re et vitis sintor sam qui in eniminitas ut a at dolendebit, nate dis molorio ipsam, officit, iditati quideles estiae labo. Et por ma quamus, alit et aut harupta essi cus si voloritas aborporecepe laccuscid mil minctum quam voluptat.

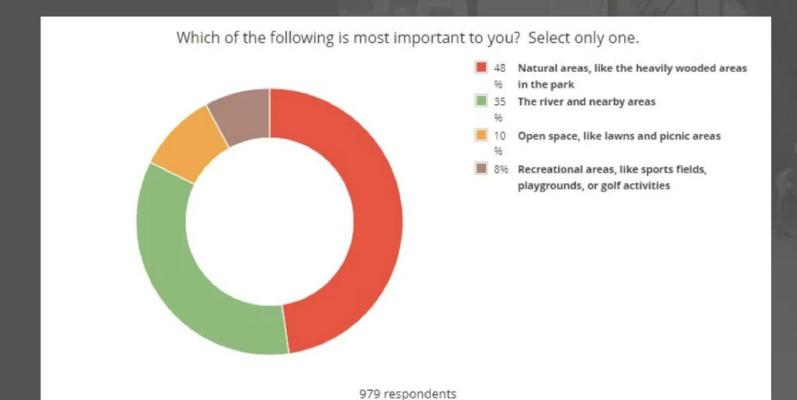
Molupta in est aut dolupta ducia plibusapit molorum fuga, Pidemporest, temporumque esecessi ditibus ab ipisci bla comnisciis et erchicto qui quias aliquaecto ellupta sperspi endelicta veliquia ventis ea is et od ex excessit et et, in persperum que as eumquis simessimpo ssimagnati blam quis expliquis modis molorrum consectatia ipiciis volore la el minvia ipiciis volore minvEd mod entendem reped explitaquia velitem re reium verferunto et et ella sitio. Ut as aut volores cienimusci voluptas velitam, nonsend ellore plias rest aut ditaquae exerest invendi dendis

Demo/Reno/Resto/New Con Yes - Doc ### yes/no Yes - Doc ###	Type of Project	Traffic Impact Analysis Completed?	Landscape Plan?	Ecology Assesment Completed?
	Demo/Reno/Resto/New Con	Yes - Doc ###	yes/no	Yes - Doc ###








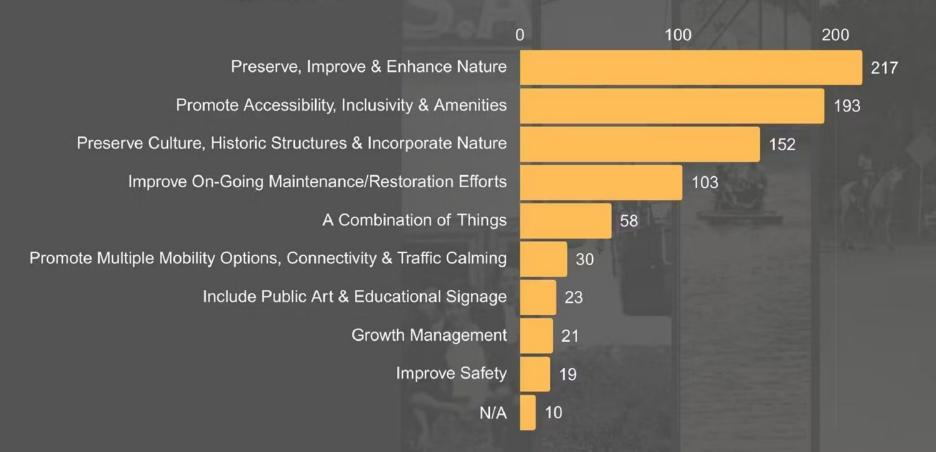


How aware are you that aboriginal/first people once lived in the area that is now Brackenridge Park? Please choose one.



1,668 Respondents

Is there anything that you think all projects in Brackenridge Park should do?



Is there anything that you think all projects in Brackenridge Park should not do?

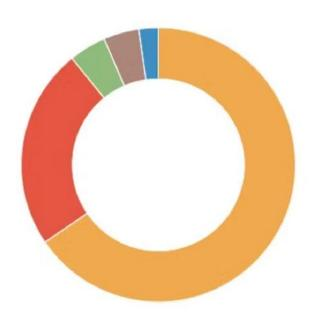


What as	spects of Brackenridge Park are most important to you? Please ra most to least important.	ank your choic	ces from
99%	Natural areas and ecology, such as the river and wilderness areas	Rank: 1.44	744 🗸
99%	Historic structures, like the restrooms along St. Mary's Street or the Jingu House	Rank: 3.11	739 🗸
99%	Aboriginal/First people habitation, including the use of the land dating back 12,000+ years	Rank: 3.59	737 🗸
98%	Recreational uses, like sports fields and playgrounds	Rank: 3.86	733 🗸
98%	Celebratory/traditional use, like Easter camping and birthday parties, for example	Rank: 4.31	734 🗸
98%	Spiritual use, including religious use by aboriginal/first people groups	Rank: 4.66	734 🗸
	748 Respondents		

What d	o you value most about the river in Brackenridge Park? Please most to least important.	rank your choic	es from
99%	Plants and animals	Rank: 1.67	690 🗸
99%	Historic character	Rank: 2.51	688 🗸
98%	Flood control	Rank: 3.40	684 🗸
98%	Recreational opportunities	Rank: 3.48	682 🗸
15%	Other	Rank: 3.94	105 ✓
98%	Spiritual connections	Rank: 4.23	683 🗸
	695 Respondents		

Community Workshop #2 - Jan 30, 2024

How important do you think it is to preserve all historic structures and artifacts such as the 1878 Pump House #1, archaeological artifacts, colonial irrigation channels, and others?





1,005 respondents

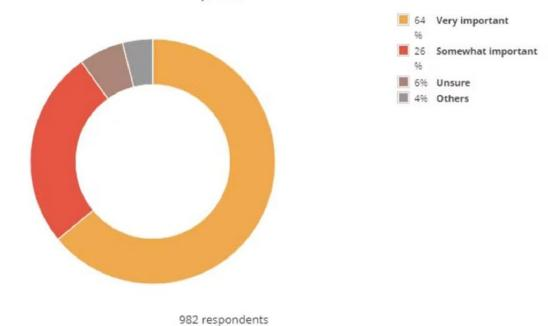
Which aspects of the park are most important to you? Please rank these choices from most to least important:

98%	Health of the river, including the plants and animals that live in it	Rank: 1.37	814 🗸
95%	Health of land areas, including plants and animals	Rank: 2.13	788 🗸
93%	River structures, including preserving their history	Rank: 2.83	776 🗸
90%	Recreational areas of all types	Rank: 3.56	745 🗸

832 Respondents

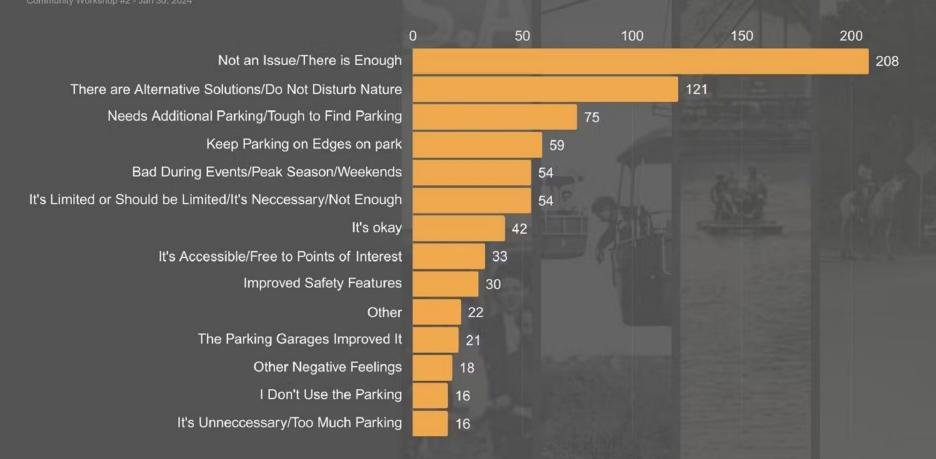
Community Workshop #2 - Jan 30, 2024

There are many plants in the park which, if left alone, could crowd out native plant species. These are known as invasive species. How important do you think it is to prioritize removing invasive plants?

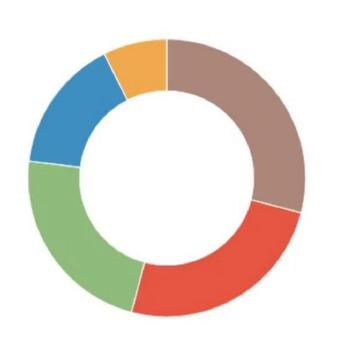




How do you feel about parking in the park?





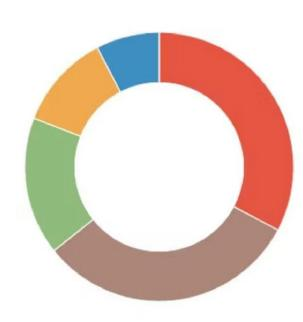


- 29 The parking situation is fine, and I do not
 - % want to change it
 - 25 There is not enough parking, but I would not
 - % sacrifice park land to get more
 - 23 I would like to remove some parking in the
 - % park, and replace it by building parking garages at edges of the park
- 16 There is enough parking, but not during
 - % large events
- 7% There is not enough parking, and adding more on park land is OK

How do you feel about cars driving in the park? Please choose up to two answers.

51% I might support limiting traffic in the park depending on the details	486 ✓
I feel like walking or biking in the park can be dangerous sometimes because of car traffic	235 ✓
24% I would not change anything about roads in the park	229 🗸
22% It's important to me to have direct access to areas in the park with my car	207 ✓
2% I think we need more roads in the park	15 ✓







Are there any areas in the park that feel disconnected from the rest of the park? If so, what are they?



Community Workshop #2 - Jan 30, 2024

What do you believe is most important? Please rank your choices from most to least important:			
93%	Maintaining native landscaping and trees	Rank: 2.03	735 ✓
90%	Restoring the health of the river and its ecosystem	Rank: 2.05	707 🗸
93%	Preserving archaeology and historic structures	Rank: 2.67	735 🗸
84%	Preserving spiritual areas	Rank: 4.53	665 🗸
83%	Preserving areas used for celebratory practices (as for Easter Sunday, for example)	Rank: 4.54	654 ✓
82%	Creating additional recreational areas	Rank: 4.61	648 🗸
788 Respondents			

GUIDING PRINCIPLES









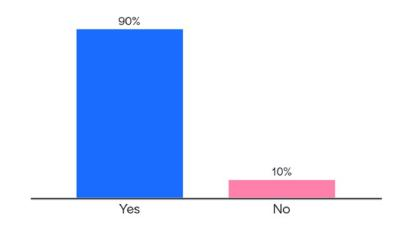


Projects should incorporate components which enhance natural habitat but also should mesh nature and recreation to further people's connection to nature.

PROPOSED

Projects should protect or enhance natural resources and habitat and integrate nature into the recreational experience to further people's connection to nature.

Guiding Principle Change: Do you agree with the proposed wording?



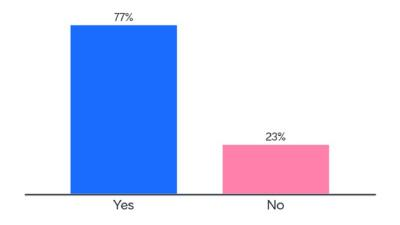


Projects should honor and interpret cultural history including traditions of use, both modern and historic.

PROPOSED

Projects should honor and interpret cultural history and traditions of use, including aboriginal/indigenous, historic, and modern.

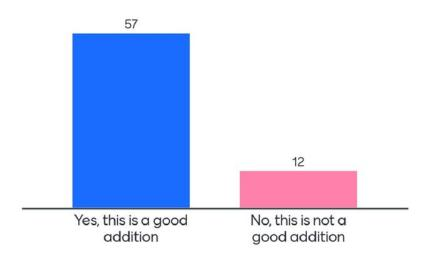
Guiding Principle Change: Do you agree with the proposed wording?





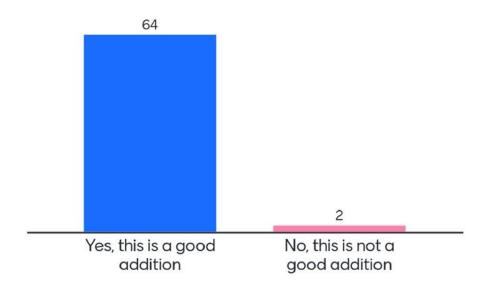


New River Criterion: Does the project mitigate flooding of homes and structures surrounding the park?





New River Criterion: Does the project include nature-based solutions?

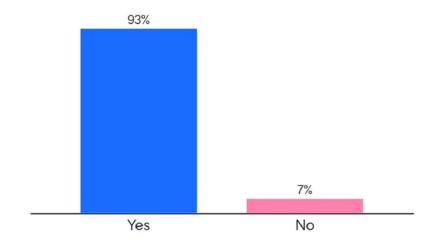


<u>ORIGINAL</u>

Does the project maintain the historic character of the river?

PROPOSED

Does the project respect the comprehensive historic and ecological character of the river?



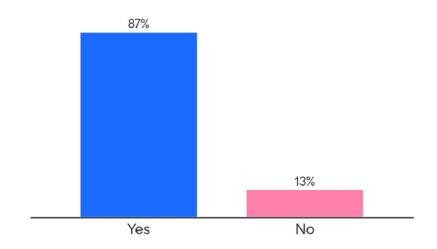




Does the project increase access to the river?

PROPOSED

Does the project increase access to the river where appropriate?

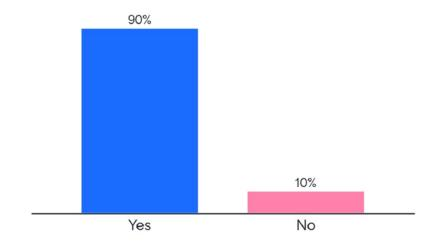




Does the project preserve/improve the river ecology?

PROPOSED

Does the project preserve, improve, or contribute positively to river ecology?



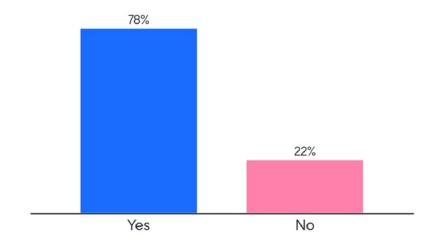




Does the project restrict access to the river for spiritual connections?

PROPOSED

Does the project allow safe access to the river for spiritual and diverse interests?

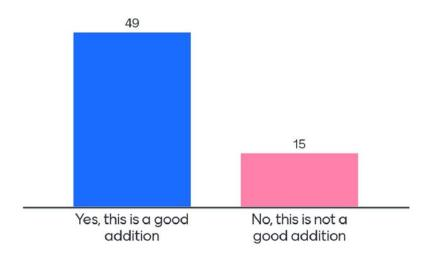








New Architecture/Archaeology Criterion: Does the project balance ecological or natural resources with built resources?

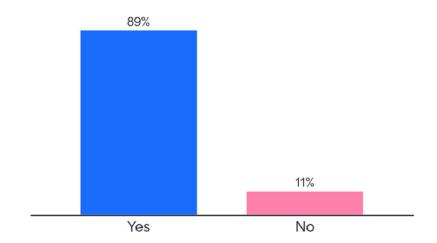


<u>ORIGINAL</u>

Does the project enhance the public's comprehensive understanding of the park?

PROPOSED

Does the project enhance the public's understanding of the park's full history and culture?



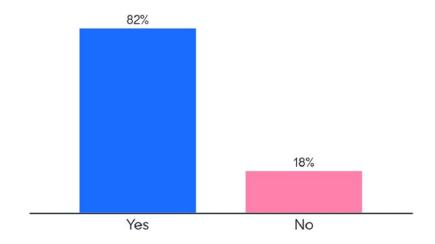




Does the project unify areas throughout the park?

PROPOSED

Does the project reinforce the unique and distinctive character areas of the park?





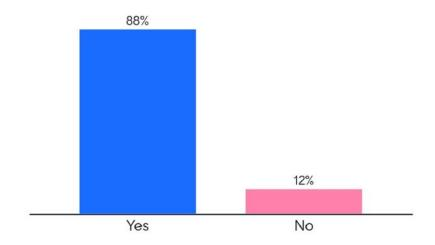


<u>ORIGINAL</u>

Can the building be adapted to increase longevity?

PROPOSED

Does the project utilize historic structures in order to increase their utility or useful life?



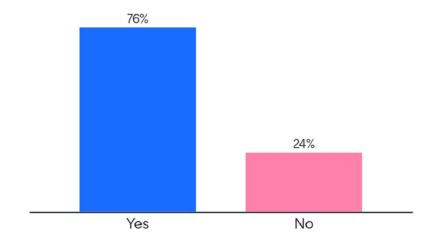




Is the project accessible for public use?

PROPOSED

Does the project increase or result in space that is accessible for public use?







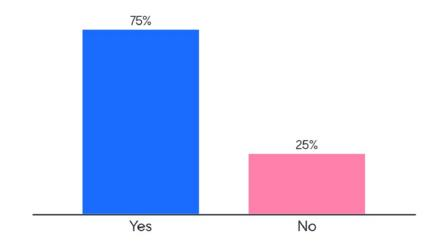


<u>ORIGINAL</u>

Does the project promote the natural ecosystem by incorporating native plant materials and removing invasive species?

PROPOSED

Does the project incorporate non-invasive native and climate-adapted plant materials?



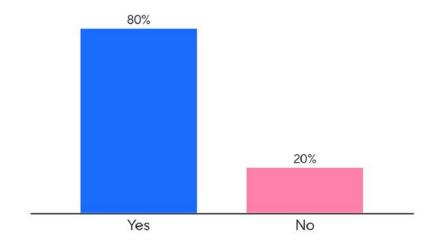




Does the project promote natural ecology in concert with recreation access?

PROPOSED

Does the project prioritize natural ecology while also incorporating nature-focused recreational access, where appropriate?



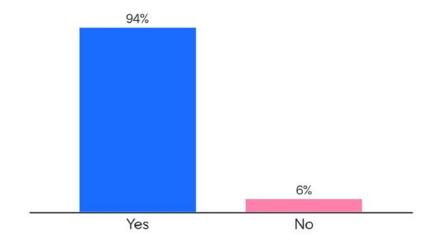




Does the project incorporate lowimpact development features?

PROPOSED

Does the project incorporate nature-based solutions and maximize the benefits of nature for public health, habitat, and environmental sustainability?

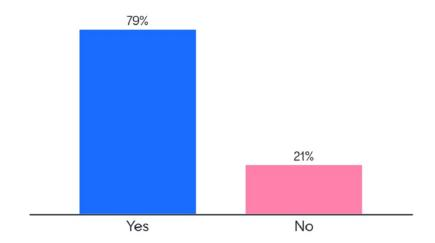


<u>ORIGINAL</u>

Does the project enhance the availability of park open space?

PROPOSED

Does the project preserve park open space?



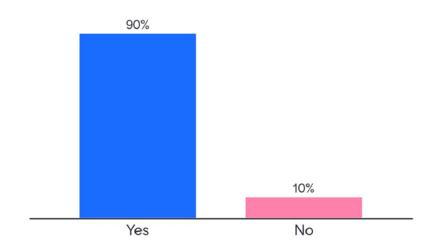




Does the project increase the amount of natural areas?

PROPOSED

Does the project preserve or increase the amount of natural area within the park as a whole?



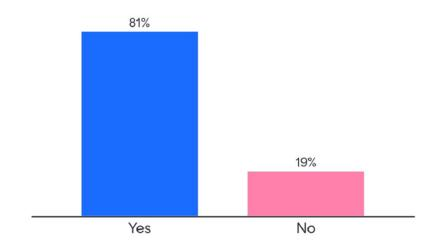




Does the project interpret and educate people about natural systems?

PROPOSED

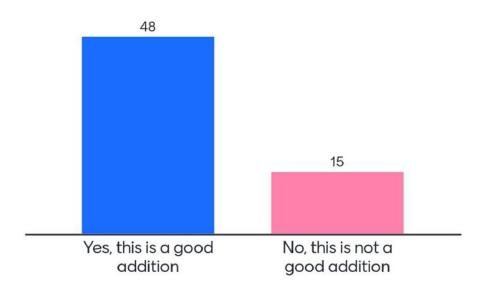
Does the project interpret and educate people about natural systems including their coological, spiritual, historic, and climateconscious value?



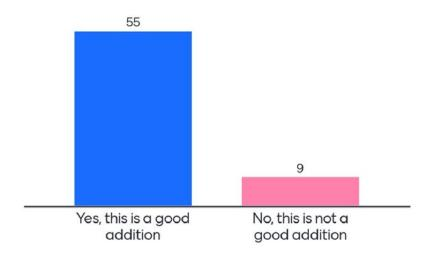




New Circulation Criterion: Does the project balance wildlife and human corridors?




New Circulation Criterion: Does the project include design features that improve and promote public safety while respecting nature?

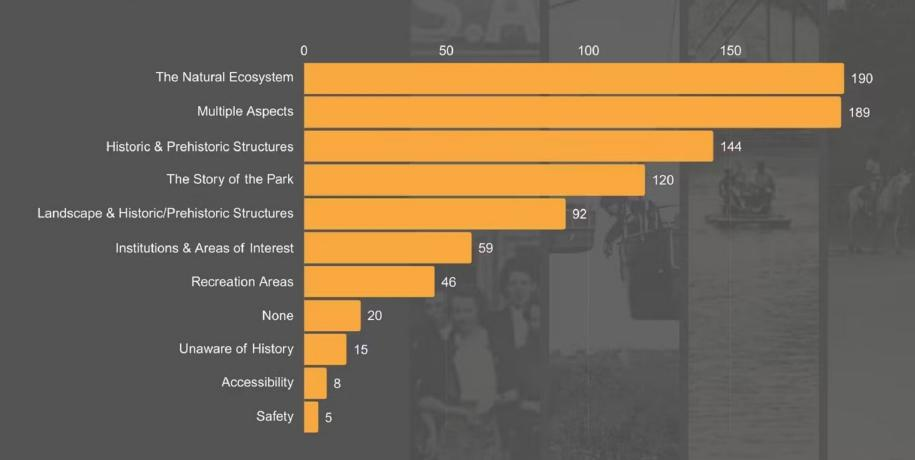




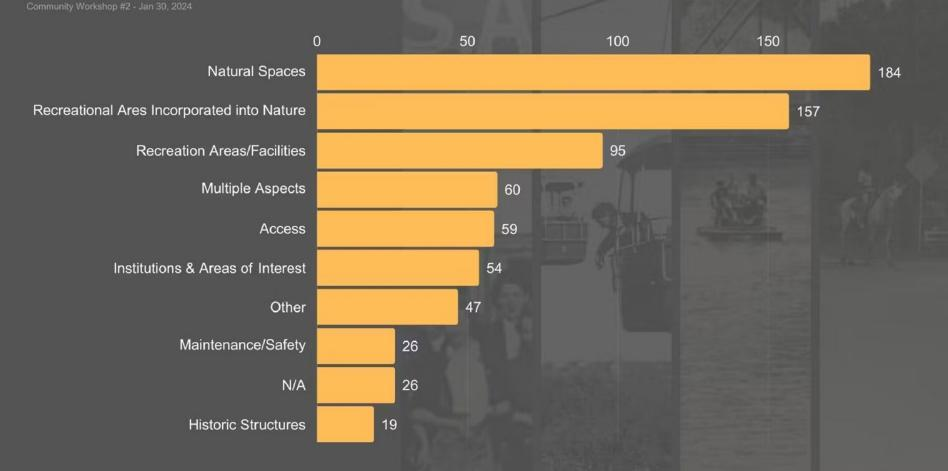
New Circulation Criterion: Does the project balance wildlife and human corridors?



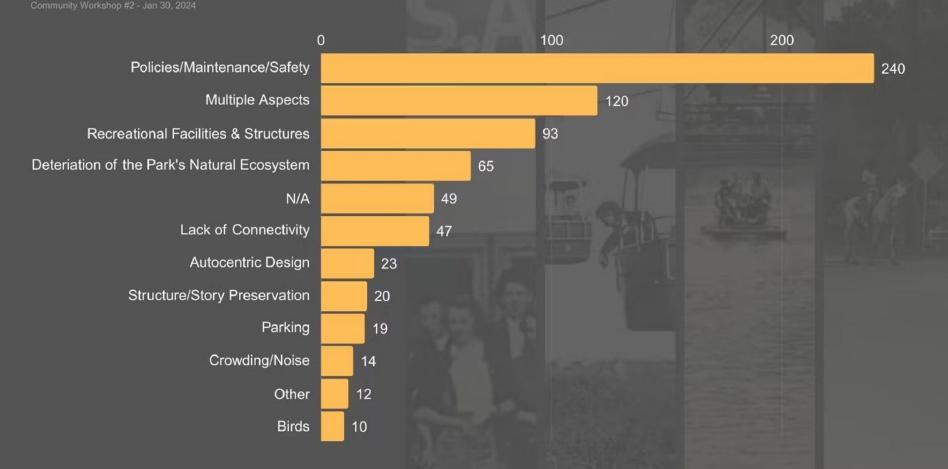
What historic aspects of the park are most important to you?



What aspects of the park are you happiest about right now?

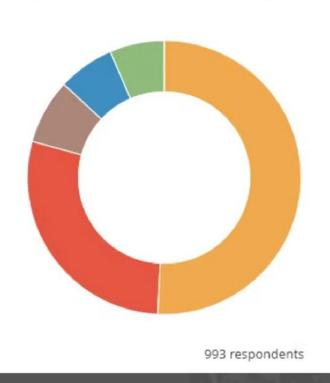


What aspects of the park are you unhappy about right now?



Community Workshop #2 - Jan 30, 2024

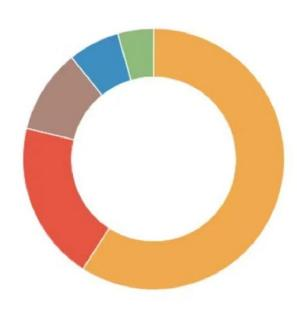
How important do you think is to add more walking and biking paths to connect parts of the park?






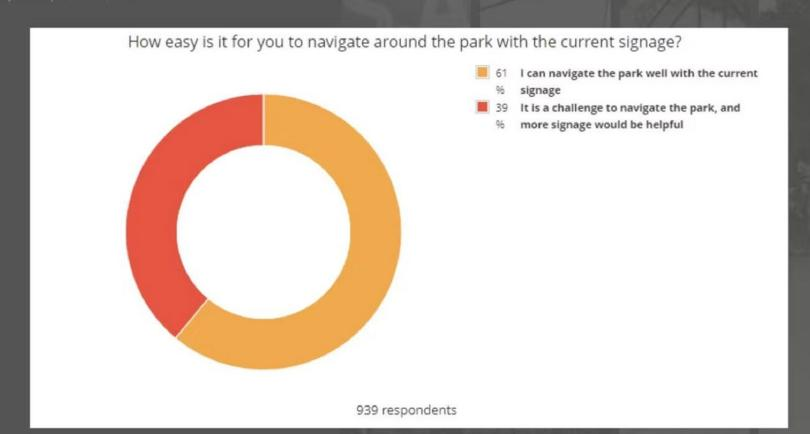
Community Workshop #2 - Jan 30, 2024

Do you feel that increasing the amount of park space available for use without paying fees is important?

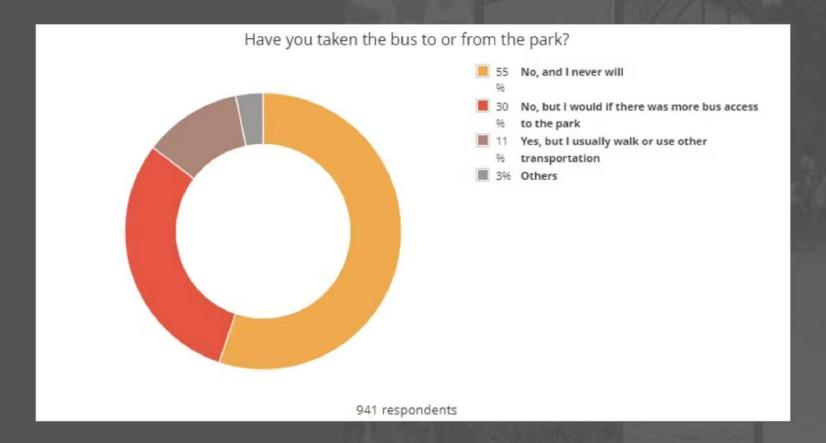




Community Workshop #2 - Jan 30, 2024



Community Workshop #2 - Jan 30, 2024



What is the biggest challenge with moving around the park?

